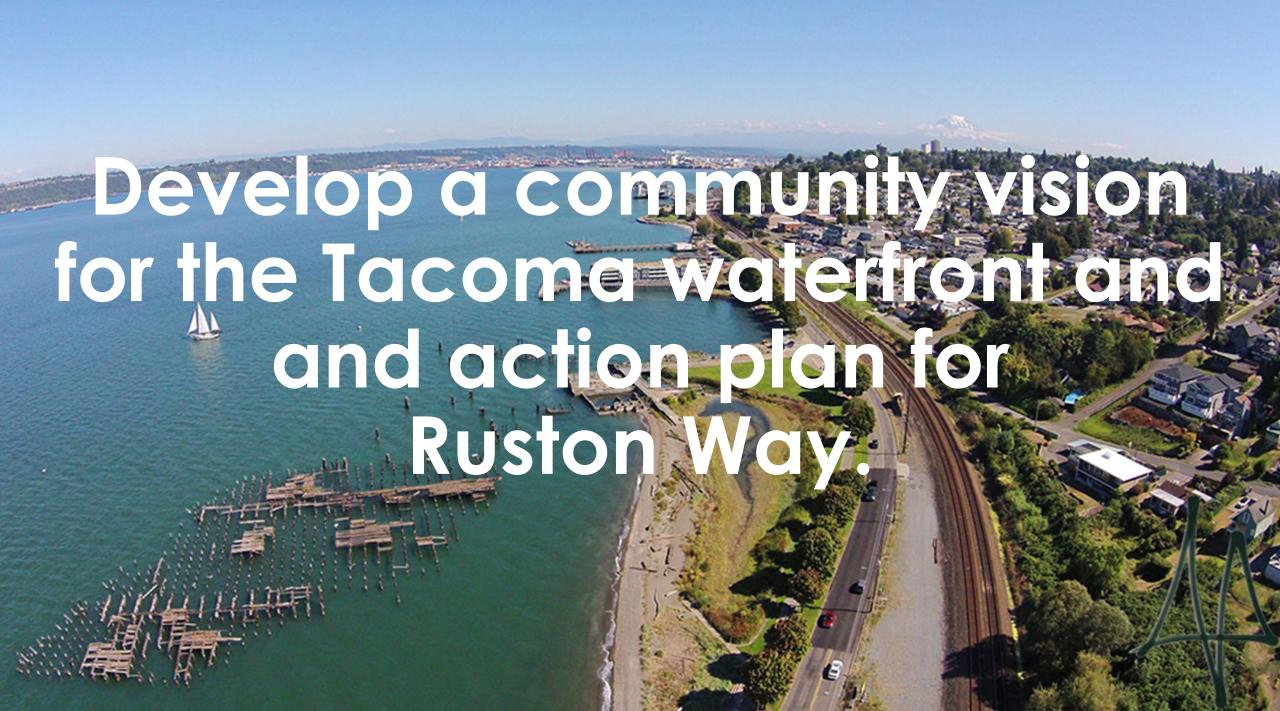
# Envision Our Waterfront


















# Principles—







# Focus Areas—Nature Mobility Uses

#### Nature—







# Mobility—





#### Uses—





# Planning for Sea Level Rise

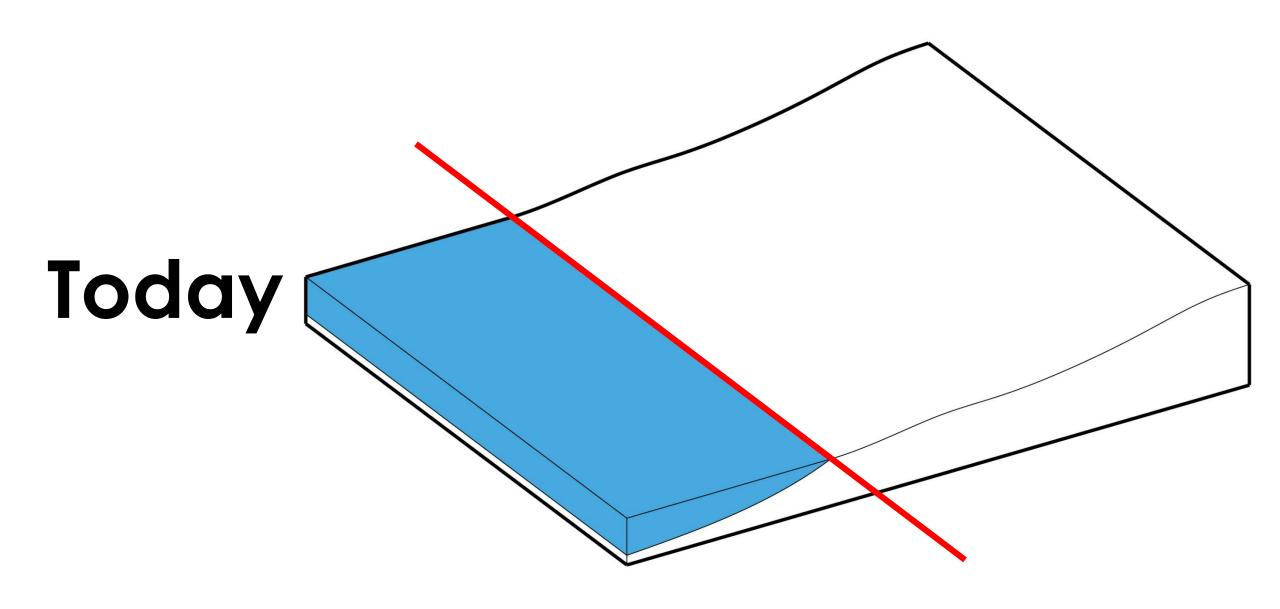






# Tacoma Resilience Plan Probability 1-5%

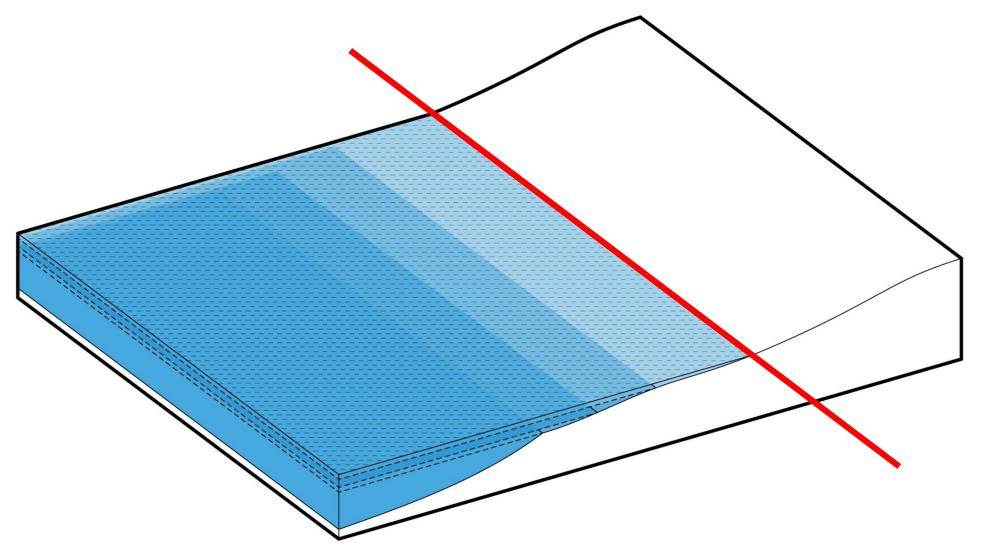
Ruston Way Vision Plan Probability 17-83%

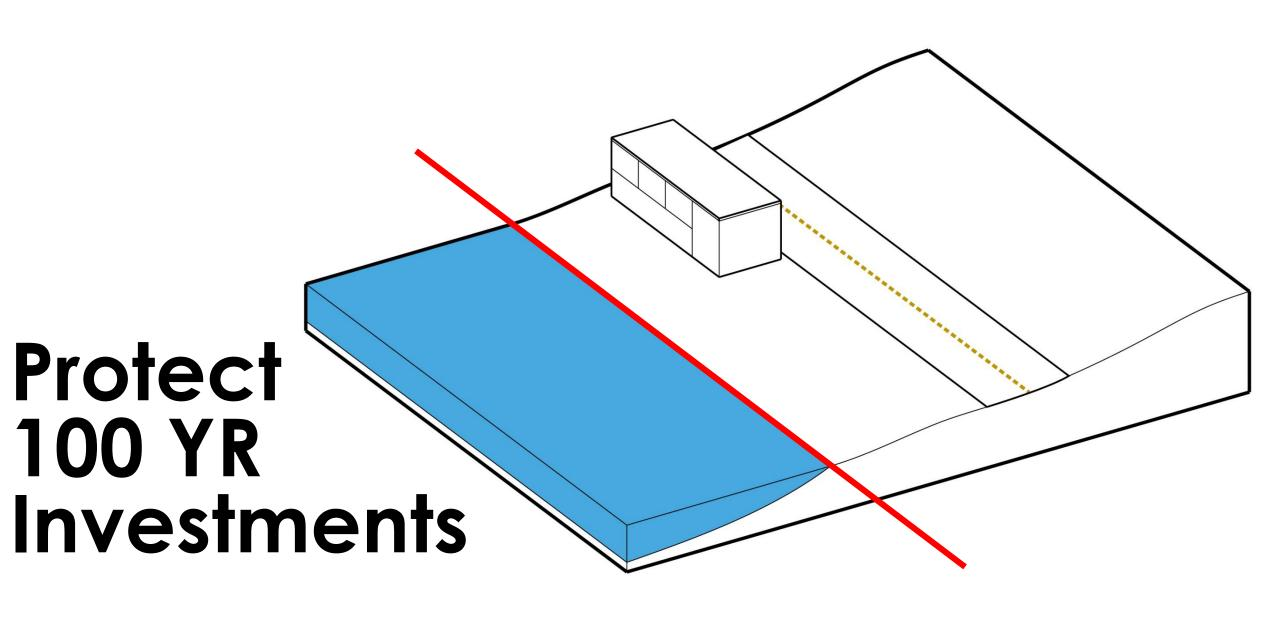


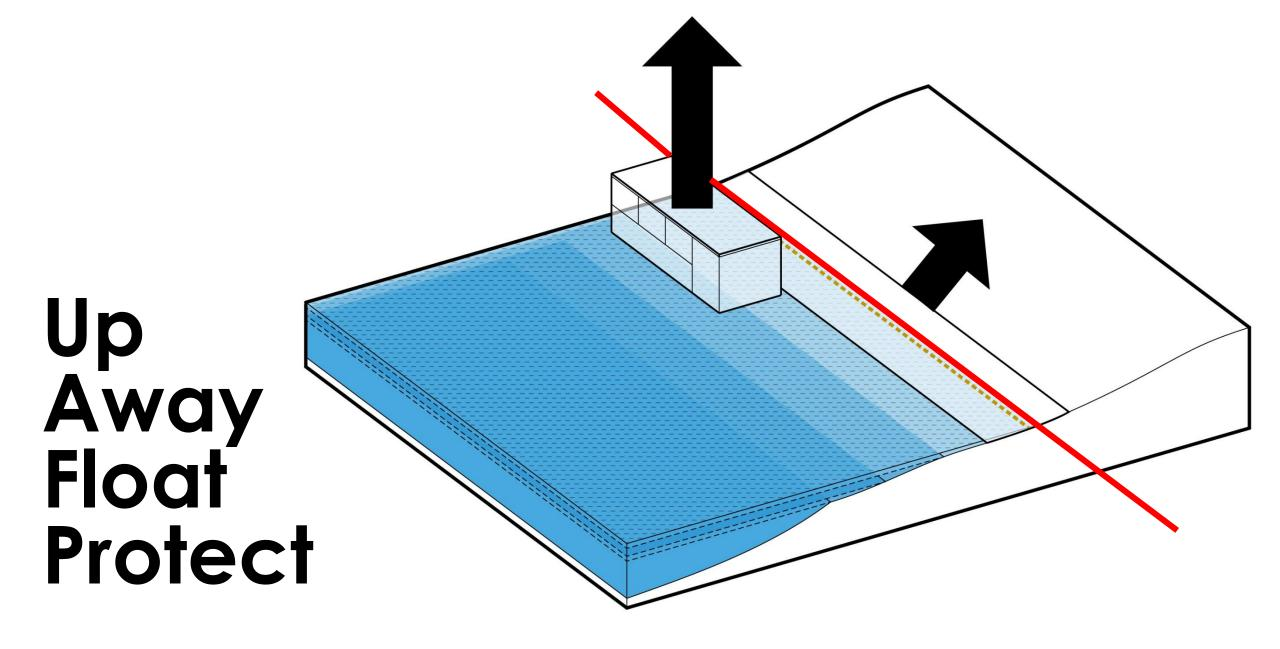
12" 2050

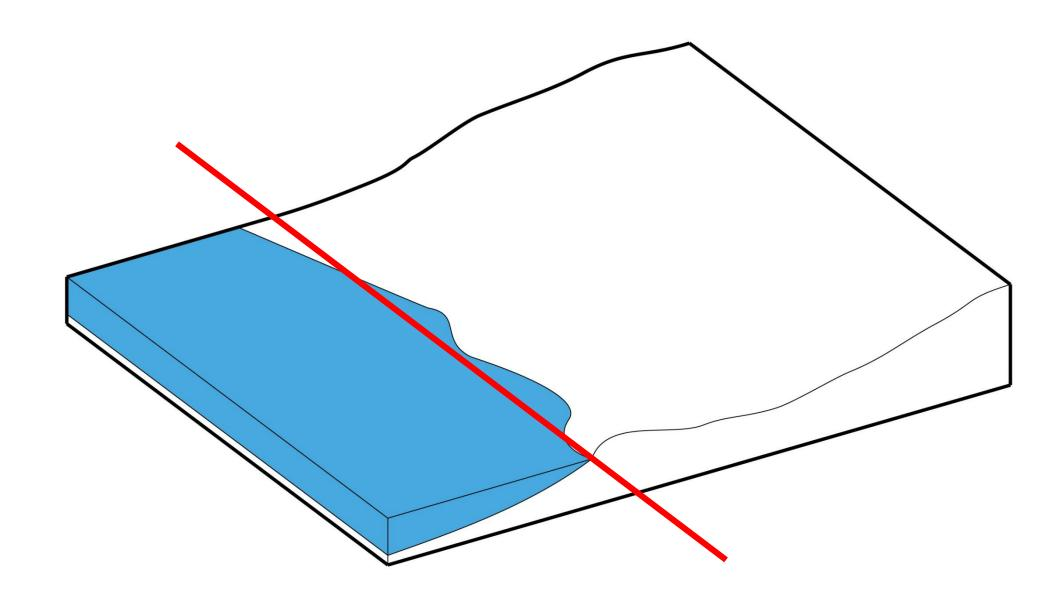
36" 2100

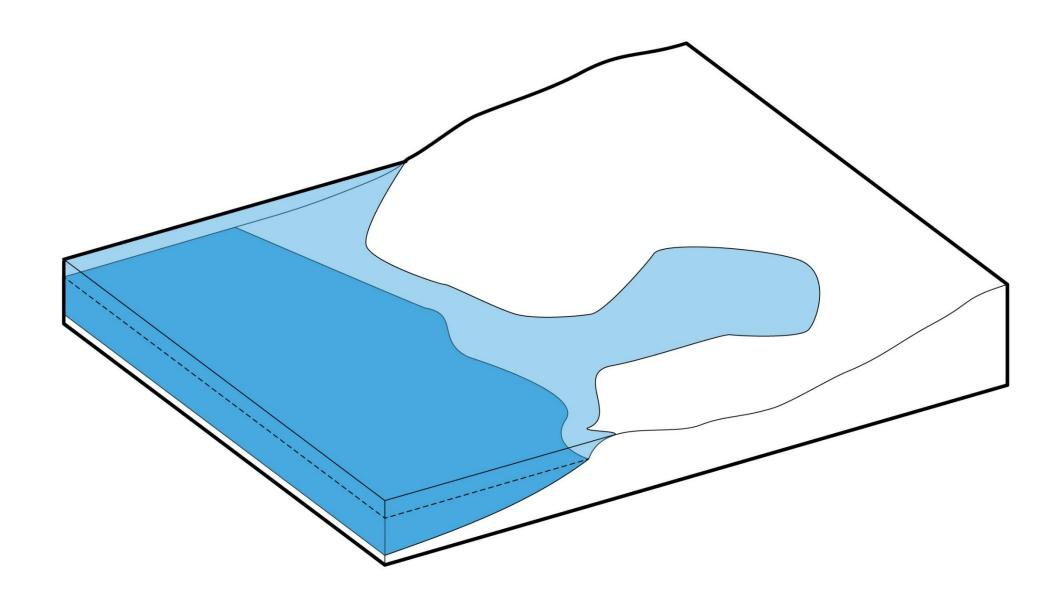
# Storm Impact +18"







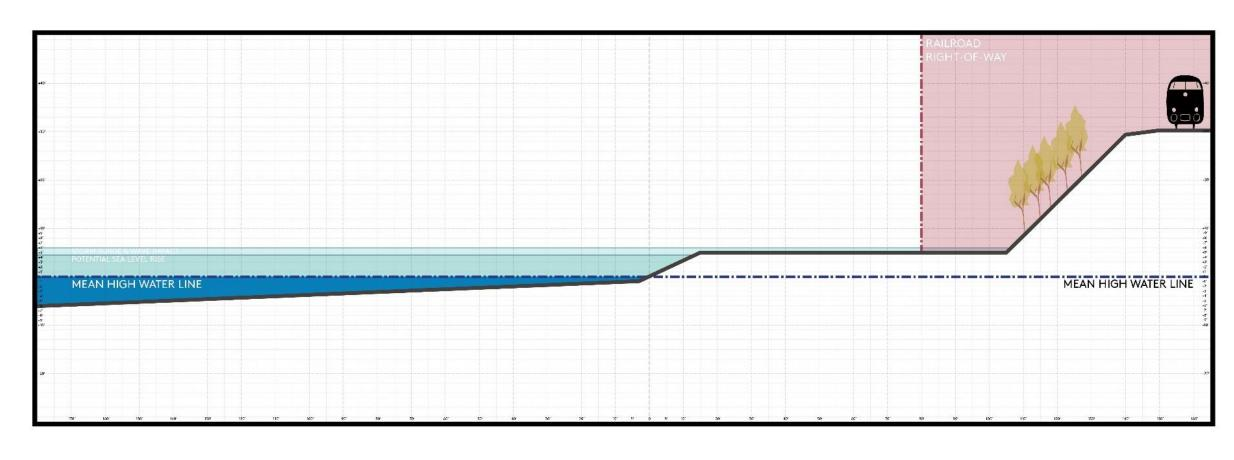


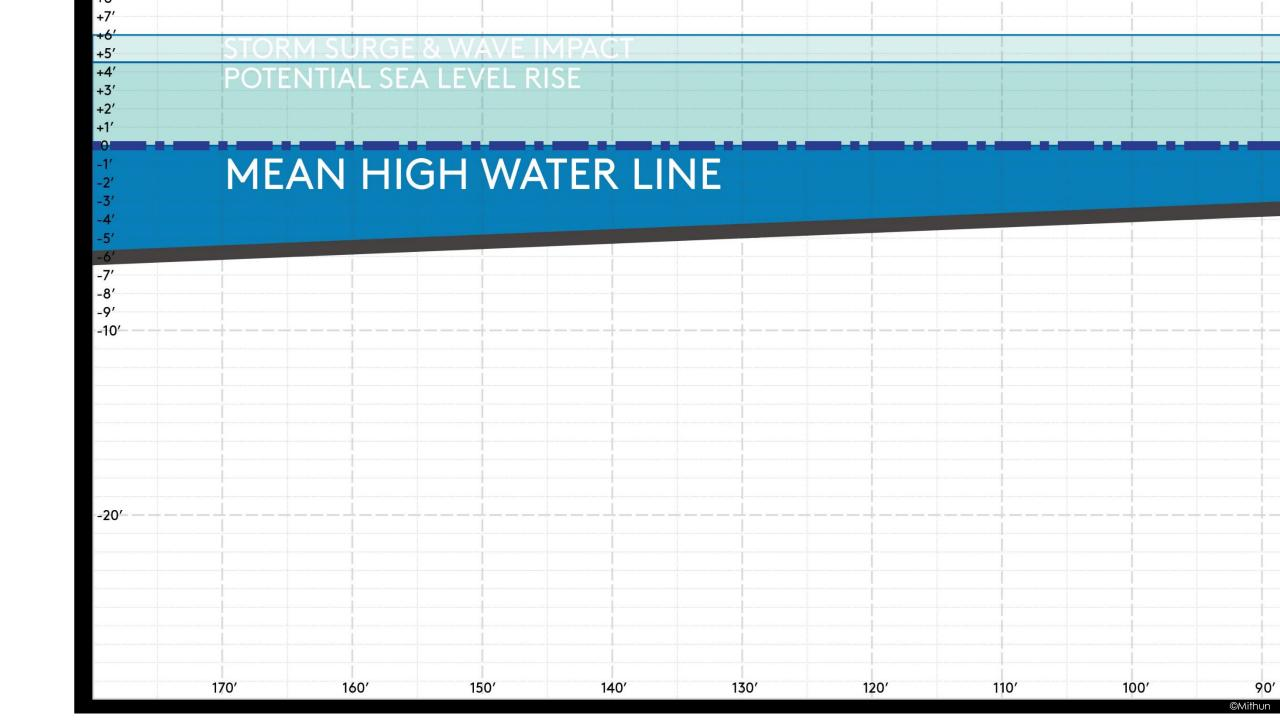





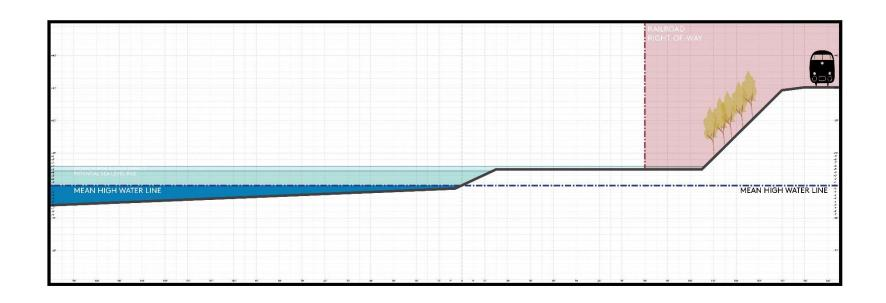
# Building your waterfront—

## Our Ruston Way Waterfront

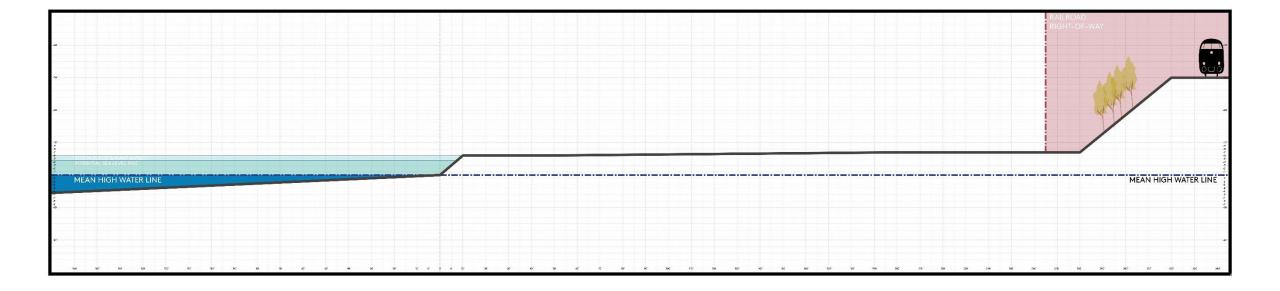




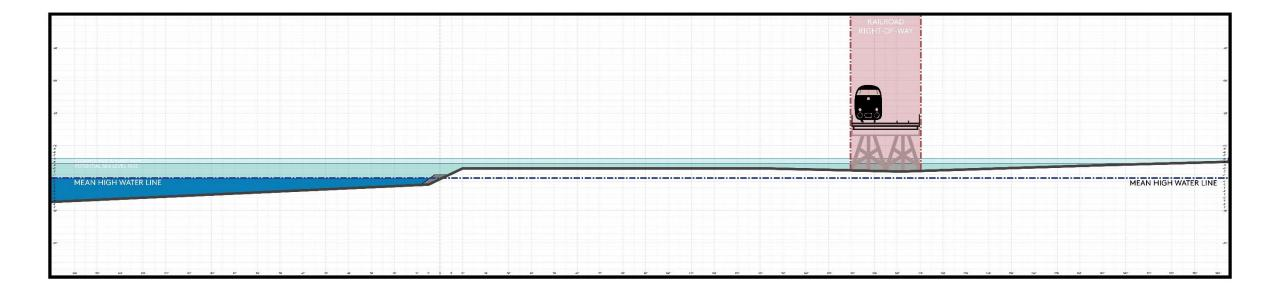




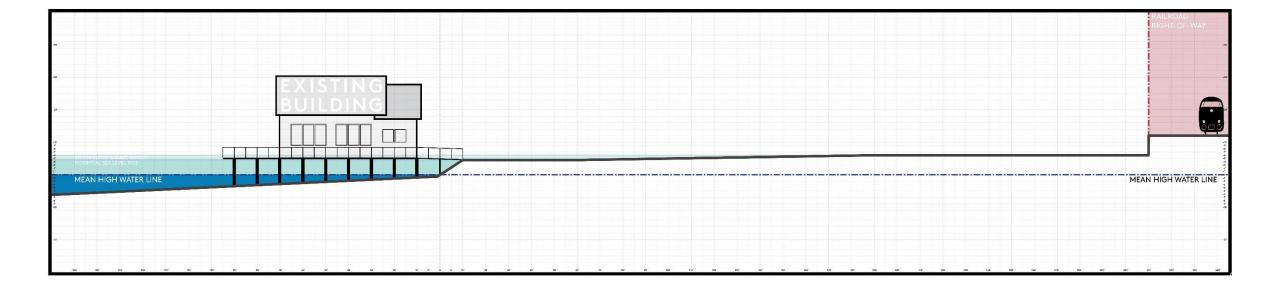




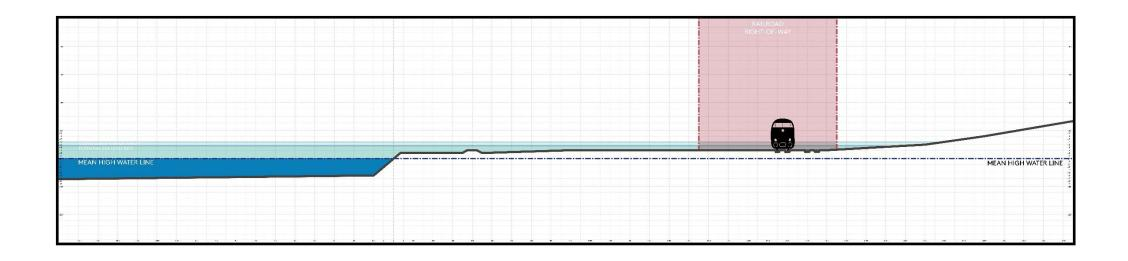


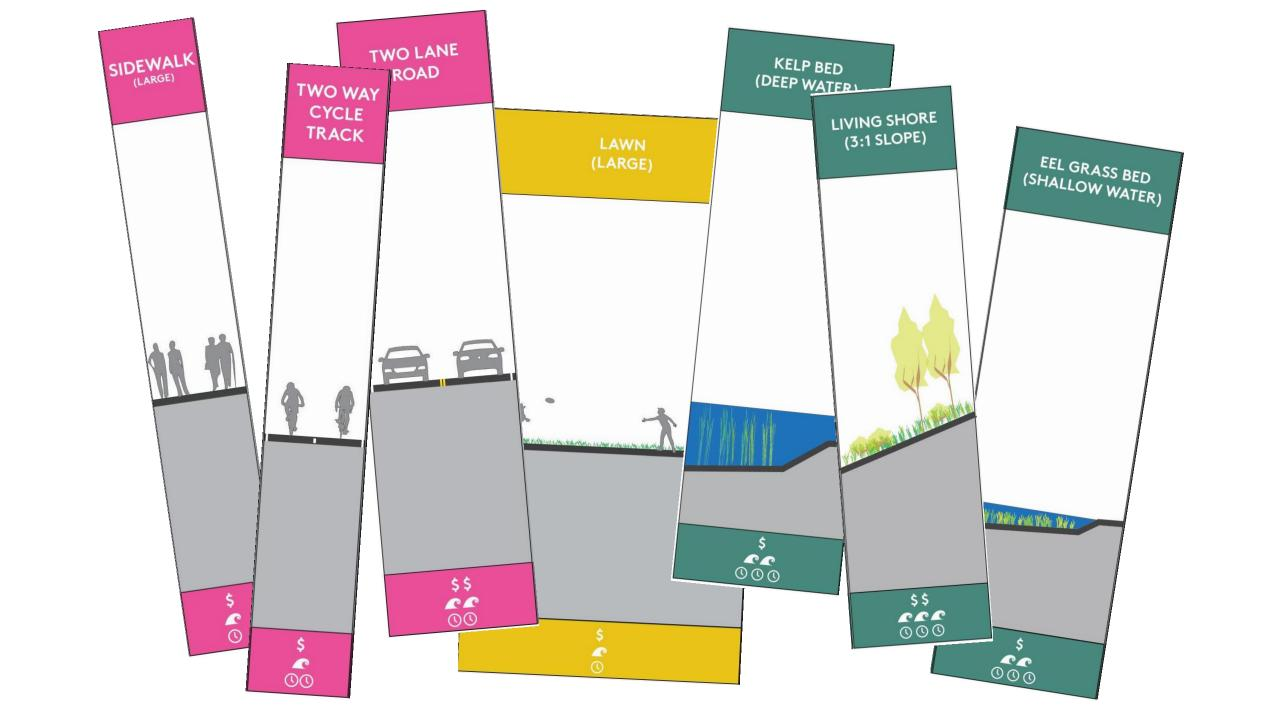












KELP BED (DEEP WATER)	EEL GRASS BEI (SHALLOW WAT		SIDEWALK (LARGE)	LAWN (LARGE		LAWN (LARGE)	TWO LANE ROAD
	Y Y I I YARA AND AND MAN	Water State of the		Section and advantage	4 9		
\$ 000	\$ <b>&amp;</b> © © ©	\$\$ <b>~~~</b> ©©©	\$ <b>~</b> •	\$ 	\$ ©©	\$ ©	\$\$ ©©

KELP BED (DEEP WATER)	EEL GRASS BEI (SHALLOW WAT		SIDEWALK (LARGE)	LAWN (LARG	
	A. A. C. Labour Sont Apple 1988	A CONTRACTOR OF THE PARTY OF TH	11 11		
\$ <b>&amp;</b> & ©©©	\$ ©©	\$\$ ©©©	\$ 	\$	\$ \$ © ©





### **Next Steps:**

#### DATA

SHORELINE CONDITIONS ASSESSMENT
TRANSPORTATION & PARKING ASSESSMENT
EQUITY CENTERED CORRIDOR VALUATION

#### **GOVERNANCE**

POLICY REVIEW & UPDATES
FUNDING & PARTNERSHIPS

### **IMPLEMENTATION**

PILOT PROJECTS
ASSET MANAGEMENT PLAN & MASTER PLAN
MAINTENANCE & MANAGEMENT



#### FROM VISION TO ACTION

A detailed corridor assessment is required to better understand how to implement community priorities and carry the Ruston Way vision forward. After the completion of these studies, a master plan will be developed to further define the ideas and concepts set forth in this visioning process, applying strategies to specific sites and along the corridor. A parallel planning effort for pilot projects will inform and be informed by the master plan development but will be done in a more immediate time-frame. This is due to the existing degradation along the shoreline and the eminent nature of climate-change-driven storm impacts.

The result of the corridor assessments and master plan is a balance of incremental, phased and transformative projects that create a resilient and equitable waterfront and a precedent to be shared with the world.

