

#### PIONEER SQUARE ALLEY DESIGN STANDARDS

Using Nord Alley and Pioneer Passage as a testing ground, this project defined a new vision for Pioneer Square's alleys that was compelling to contemporary users, yet also found a adaptable treatment tailored to the neighborhood's rich heritage.

N /		
NAL		
Г		
ARK		
CAR		
PURVIEW	OF THE PIOI	NEER
IGN STANE	JARDS	
ISTORIC		
		Ν
Y		$\oplus$
		0

## 1973 | WITH HISTORY LAYERED BELOW

As a legacy of the Great Seattle Fire, numerous areas ways exist underneath the streets and sidewalks of Pioneer Square. While none appear to exist in Nord Alley or Pioneer Square, they do exist along the perpendicular streets and will need to be considered in any proposed design.

## 1905 | SURROUNDED BY TRANSIT

For the first time, Nord Alley and Pioneer Passage appear in their current configuration, with street cars (thin lines with small black dots) threading throughout Pioneer Square.

## 1893 | REBUILT IN BRICK

The wood buildings surrounding current Nord Alley and Pioneer Passage were burned down in the Great Seattle Fire of 1889. New buildings were soon to emerge, made of fire resistant brick.

### 1888 | FRAMED BY WOOD

Just before the Great Seattle Fire, Seattle was booming with rail lines coming across the mouth of the Duwamish out to the wharfs and piers of Seattle's Central Waterfront. Alleys are not even marked on the maps.

### 1856 | INTO THE CITY

Nord Alley is no longer a primary street, replaced by current Occidental Way. Streets are becoming more formalized to the north.

### 1856 | ONTO THE SAWDUST

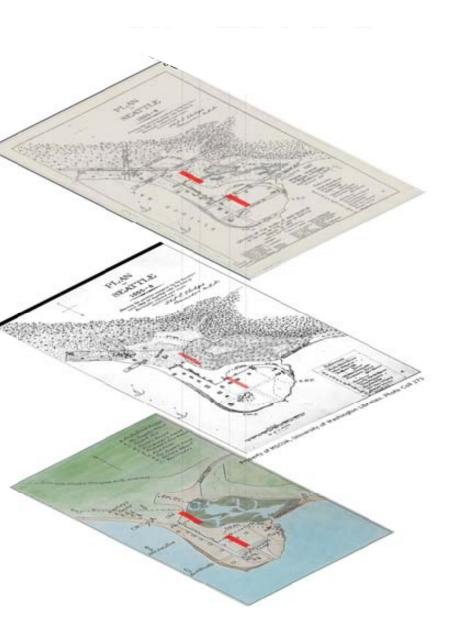
Pioneer Passage emerges on the sawdust behind Yesler's Mill.

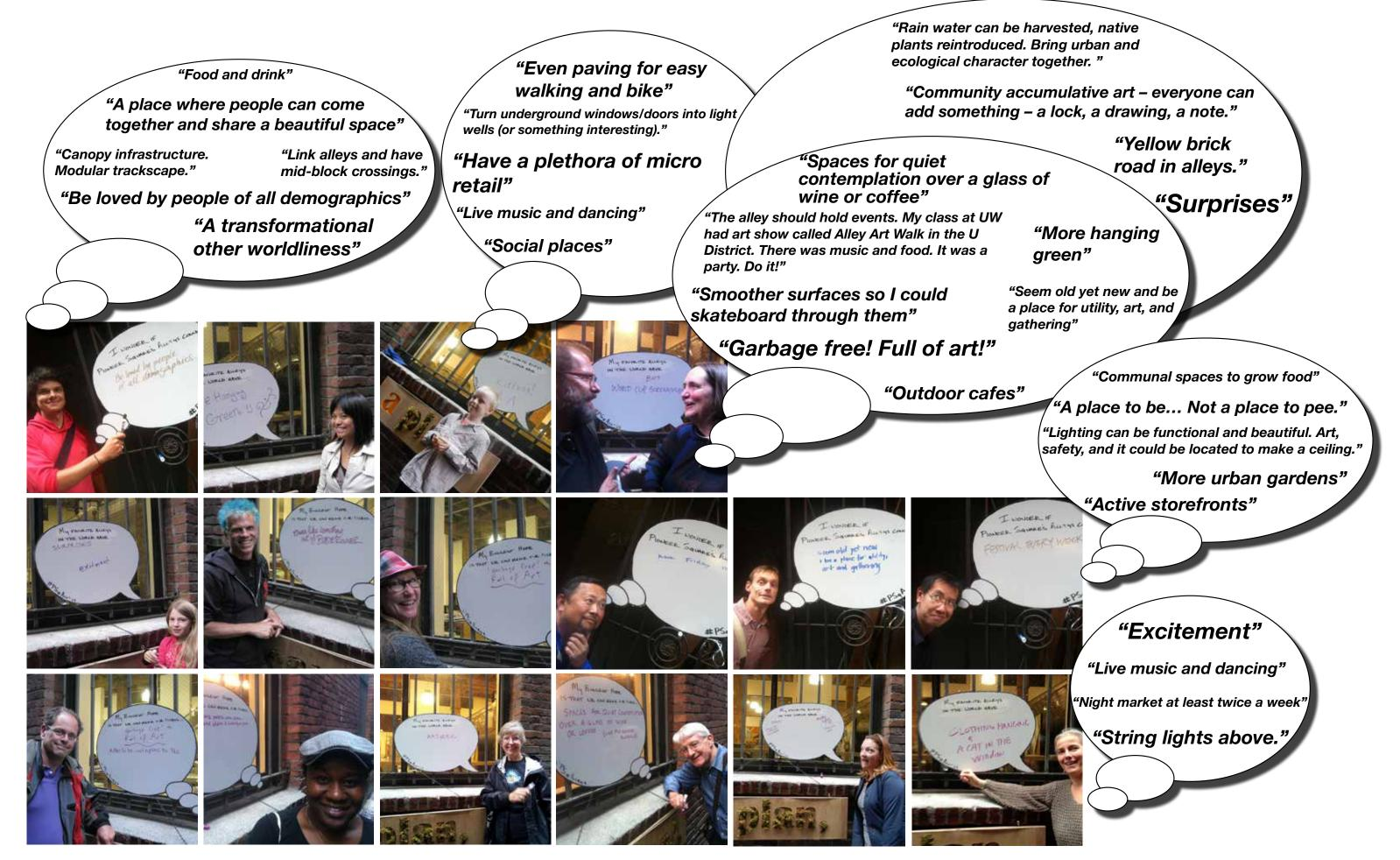
## 1855 | OUT OF THE MARSH

Nord Alley appears to be one of the original streets in Seattle; Pioneer Passage was largely marsh, soon to be filled.

#### **ROOTED IN RESEARCH**

Originally underlain by marshland, then topped by sawdust, unconsolidated fill, demolished burnt buildings, wood plank paving, subterranean areaways, speakeasies, boomtown brothels, intravenous needles, human waste and, most recently, the detritus from nearby paving projects.





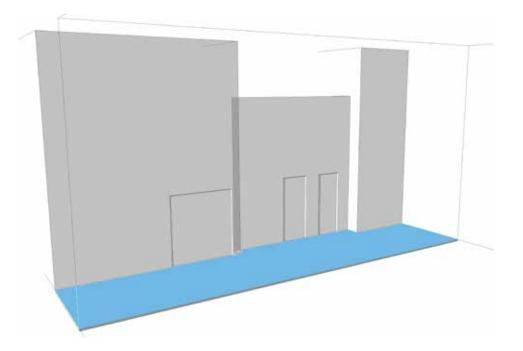
COMMUNITY OUTREACH

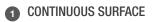
Using whiteboard thought and speech bubbles during a First Thursday Art Walk in Nord Alley, community members shared what they loved and loathed about the alleys, and what their hopes were for the alleys' future.



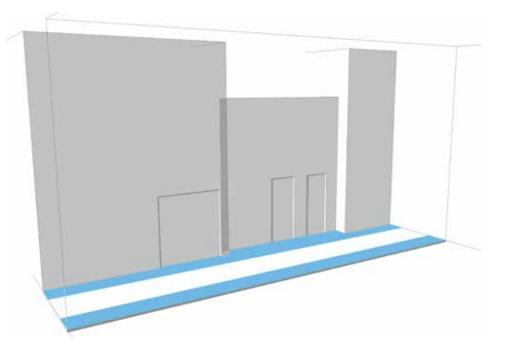
#### NIGHTSEEING TOUR

To counteract the persistent perception of the alleys as unsafe, the design team hosted a public "NightSeeing" tour of the alleys. The tour demonstrated the ways that even subtle changes in light affect our psychological perceptions of space, texture, safety and delight.



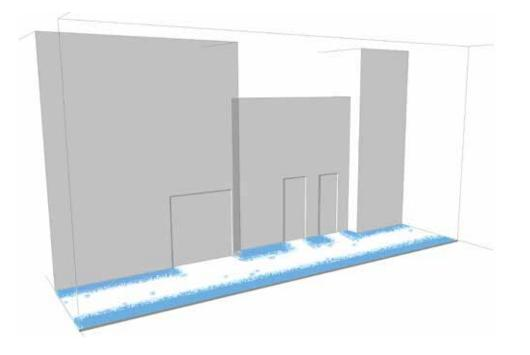


Create a continuous paved surface that is durable and that can be programmed by adjacent businesses.

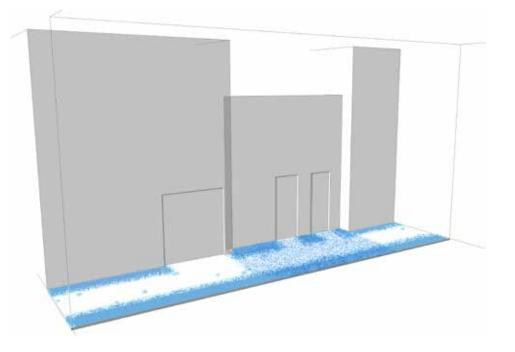


### 2 DRIVE AISLE VS PERIPHERY

Define a central drive/walk/ride aisle that is accessible with a peripheral space that can accommodate service and activation.



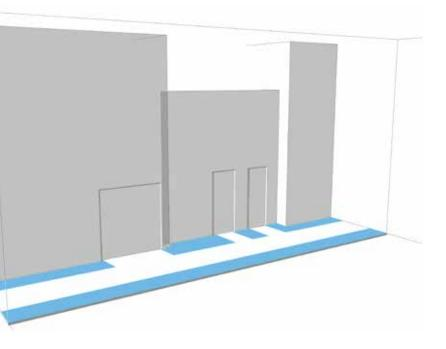
 BLUR BOUNDARIES Blur the boundaries between these spaces.



5 MIXING ZONES Where buildings step back from the alley right of way, define mixing zones that can be programmed.

#### DESIGN STRATEGIES

Taking input from the various stakeholders, the proposal for the alley employs five key strategies that are adaptable to the rest of the district's alleys.



### **3** ENTRIES AND NODES


Where there are historic entries provide an accessible invitation for those doors to reengage the alley.



MATERIALS

Turning to Pioneer Square's Richardsonian Romanesque facades for inspiration, the design team found intermixed brick and stone. The team transferred this palette to the alleys: salvaged brick pav-ers, mixed with contemporary, ADA-compliant clay bricks and granite pavers.








PIONEER PASSAGE TODAY Architectural tour groups and diners co-mingle in Pioneer Passage's mixing zone today. The alcove to the right, where the restaurant is, is the same alcove as in the previous image.





### NORD ALLEY FROM ABOVE

From above, the central aisle is clearly enclosed by the eddy spaces to the side. Stone pavers invite doors to open onto the alley as at right. The historic, non-ADA complient bricks are at the edges of the alley and feather into the more contemporary clay and stone pavers. The mixing zone can be seen in the middle distance.











IONEER SQUARE ALLEYS DESIGN MANUAL INTERNATIONAL SUSTAINABILITY INSTITUTE

OCTOBER 2015

**HISTORY LAYERED BELOW** 

1905 SURROUNDED BY TRANSIT

> 1856 ONTO THE SAWDUST

1855 OUT OF THE MARSH




1973

1893 **REBUTLT IN BRICK** 

1888 FRAMED BY WOOD

> 1856 INTO THE CITY



# Accessibility for All

5' Minimum Consistent Hard, Flat Surface

